Main Bayfield Watershed Report Card 2018



Grades:

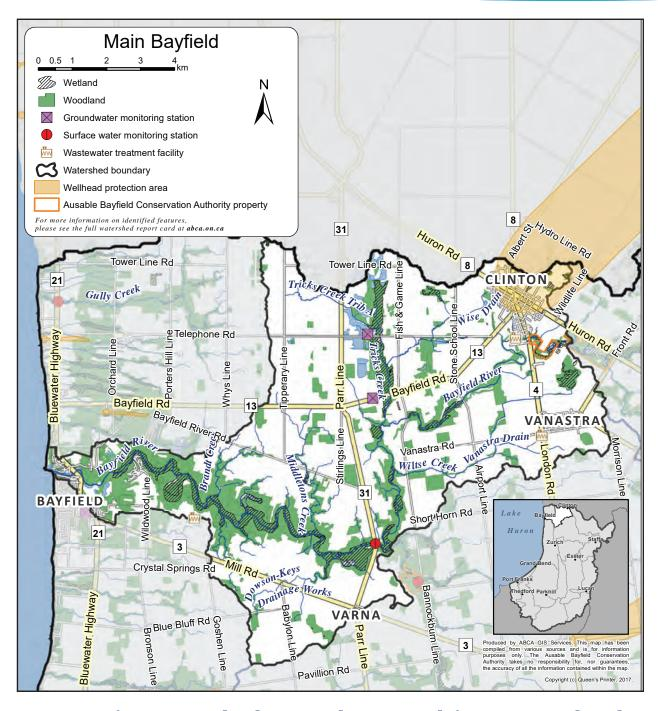
- A Excellent
- B Good
- C Fair
- D Poor
- F Very Poor





Report cards give residents information to protect and enhance watershed resources.

Report card standards were developed for consistent reporting across Ontario.



Top action needed to enhance this watershed:

• Identify cover crop, crop rotation, and conservation tillage opportunities to improve downstream water quality and habitat.

Visit back page for more actions.



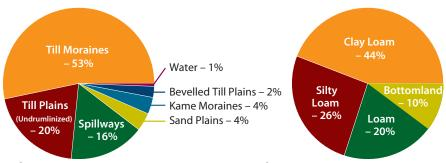
Watershed Features



Area: 92 km²

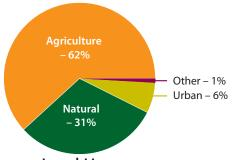
Municipalities: Bluewater, Central Huron, Huron East

Geology, soil type, and land use help explain surface water and groundwater quality and forest conditions.*



Geology (Chapman and Putnam 1984)

Soils (County Soils Maps 1951–1991)



Land Use (OMAFRA 2015)

Fishable

Fish:

- There is a resident Smallmouth Bass population, with migratory Trout and Salmon in the main channel.
- There are coldwater fish in some tributaries.

Species • at Risk:

 Three birds; three reptiles; one fish; two mussels; and three plants.*

Did you know?

Cardinal flowers prefer damp habitats and can be found in wetlands, along stream banks, and in low-lying forests. The bright red flowers are a favourite of hummingbirds in rain gardens too!



Swimmable at Local Lake Huron Beaches



- To reduce the risk of illness, refrain from swimming for 48 hours after heavy rainfall, especially when you can't see your feet in waist-deep water.
- Water quality at public beaches is monitored from June to Labour Day.
- Find results from your local public health unit and theswimguide.org

Drinkable

Municipal Drinking Water Sources

- Lake Huron (surface water) is the source of raw water for municipal drinking water for many local towns.
- Groundwater from wells is the municipal drinking water source in Brucefield, Clinton, Seaforth, Zurich, and Varna.
- Learn about your municipal well or intake at this link: sourcewaterinfo.on.ca

Private Wells

- Test your well water in spring and autumn.
- Visit ogwa.ca/Well-Wise-Testing for well protection tips.

Groundwater Conditions



- concentrations of chloride are better than the drinking water guideline at the shallow and deep provincial monitoring wells in this watershed, but nitrate concentrations are not as good and have exceeded the standard at the shallow monitoring well. (Monitoring well locations are on map).
- Your well water quality may differ from that of provincial monitoring wells.

^{*} Go to abca.ca for the complete Watershed Report Card to learn more.

Watershed Grades



Forest Conditions



Indicator	Description	Result		2017 Grade	
		2012	2017	Main Bayfield	Entire ABCA
Forest cover	 Forest cover is a percentage of a watershed that is forested. An A grade is forest covering more than 35% of a watershed. 	22.6%	22.9%	С	D (14.2%)
Forest interior	 Forest interior is the percentage of a watershed with forest cover that is at least 100 metres from the forest's edge. Some birds need this area to nest and breed. An A grade is forest interior covering more than 11.5%. 	4.4%	4.7%	D	D (3.3%)
Streamside cover	 Streamside cover is the percentage of the 30-metre area on both sides of open streams that is forested. An A grade is forest covering more than 57.5% of this streamside area. 	57.1%	54.8%	В	C (32.6%)



Overwinter Vegetative Cover on Agricultural Lands

- Agriculture comprises 62 per cent of the land use in this watershed.
- A minimum of 30 per cent of overwinter vegetative cover on agricultural lands might be expected if fields were in a corn-soybean-wheat rotation.
- Overwinter vegetative cover on agricultural lands, in this watershed, ranged from 16 to 24 per cent in recent aerial photography.*



Surface Water Quality



Indicator	Description	Result		2017 Grade	
		2012	2017	Main Bayfield	Entire ABCA
Total phosphorus	 Total phosphorus is a nutrient. It enhances plant growth. It contributes to excess algae and low oxygen in streams. An A grade is a 75th-percentile* total phosphorus concentration of less than 0.020 mg/L. 	0.021 mg/L	0.025 mg/L	В	D (0.073)
E. coli (Escherichia coli)	 E. coli are bacteria found in human and animal waste. Their presence indicates water may contain other disease-causing organisms. An A grade is a geometric-mean* E. coli concentration of no more than 30 colony forming units (cfu) per 100 mL. 	68 cfu/ 100 mL	70 cfu/ 100 mL	В	C (104)
Benthic invertebrates	 Benthic invertebrates are small animals, without backbones, that live in stream sediments. Family Biotic Index (FBI) summarizes the numbers and types of these animals in a sediment sample. Values, from 1 (healthy) to 10 (degraded), reflect stream health. An A grade is an average FBI value of no more than 4.25. 	4.55	4.70	В	C (5.59)

^{*} The complete *Ausable Bayfield Watershed Report Card* at **abca.ca** has information on 2007 grades, definitions (such as 75th percentile and geometric mean), methods, and results.

Next Steps

How can you help?

You can:

 Connect small woodlots to the forest in the Bayfield River valley.

Your community can:

 Support work to maintain a Blue Flag designation for the Bayfield Beach and Marina.

Local agencies can:

 Revisit Trick's Creek
 Watershed Plan (2010) and evaluate stewardship efforts.

Take action!

We can help you to develop an individual action plan for your property. Interested in monitoring your watershed? Call us to find out how.



Thumbs up!

The Mayhew family, the Bayfield River Valley Trail Association, and the Huron Tract Land Trust Conservancy, have protected key properties in the Bayfield area.

Grants

Funding may
be available to
help you plant
trees, control erosion,
and improve water
quality.
Call us to find out more.

Links to the Great Lakes

No matter where you live in the watershed, you are linked to the Great Lakes.

We rely on the lake as a source of drinking water, economic activity, and recreation.

Your personal action can make a difference for Lake Huron.

Visit lakehuroncommunityaction.ca



Ausable Bayfield Conservation Authority (ABCA), 71108 Morrison Line, RR 3 Exeter, ON • N0M 1S5 • Phone: 519-235-2610 • Toll-free: 1-888-286-2610 Facsimile: 519-235-1963 • E-mail: info@abca.ca • Website: abca.ca

Visit **abca.ca** for the complete *Watershed Report Card* for all Ausable Bayfield watersheds.