Little Ausable Watershed Report Card 2018



Grades:

- A Excellent
- B Good
- C Fair
- D Poor
- F Very Poor





Report cards give residents information to protect and enhance watershed resources.

Report card standards were developed for consistent reporting across Ontario.



Top action needed to enhance this watershed:

• Plant cover crops for enhanced soil health and rotate crops. *Visit back page for more actions.*



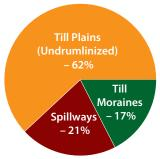
Watershed Features

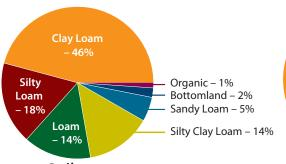


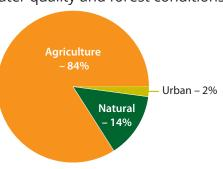
Area: 156 km²

Municipalities: Lucan Biddulph, North Middlesex, Perth South, South Huron

Geology, soil type, and land use help explain surface water and groundwater quality and forest conditions.*







Geology (Chapman and Putnam 1984)

Soils (County Soils Maps 1951–1991)

Land Use (OMAFRA 2015)

Fishable

• There are warmwater fish in the main channel with Smallmouth Bass & migratory Rainbow Trout.

Fish:

- There are baitfish in the tributaries.
- Potential habitat for fish species at risk.

at Risk:

Species • One bird; one reptile; one fish; two mussels; and one plant.*

Did you know?

Black Redhorse is a threatened



fish species and member of the sucker family. Planting cover crops, streamside buffers and protecting wetlands help keep water clean and clear for these bottom-feeders.

Swimmable at Local Lake Huron Beaches



- To reduce the risk of illness, refrain from swimming for 48 hours after heavy rainfall, especially when you can't see your feet in waist-deep water.
- Water quality at public beaches is monitored from June to Labour Day.
- Find results from your local public health unit and theswimguide.org

Drinkable

Municipal Drinking Water Sources

- Lake Huron (surface water) is the source of raw water for municipal drinking water for many local towns.
- Groundwater from wells is the municipal drinking water source in Brucefield, Clinton, Seaforth, Zurich, and Varna.
- Learn about your municipal well or intake at this link: sourcewaterinfo.on.ca

Private Wells

- Test your well water in spring and autumn.
- Visit ogwa.ca/Well-Wise-Testing for well protection tips.

Groundwater Conditions



- A provincial monitoring well does not exist in this watershed, but groundwater may be similar to a shallow provincial monitoring well northeast of Exeter. Concentrations of nitrate and chloride are better than the drinking water standard for nitrate and guideline for chloride at that well.
- Your well water quality may differ from that of provincial monitoring wells.

Watershed Grades



Forest Conditions



Indicator	Description	Result		2017 Grade	
		2012	2017	Little Ausable	Entire ABCA
Forest cover	 Forest cover is a percentage of a watershed that is forested. An A grade is forest covering more than 35% of a watershed. 	6.4%	6.5%	D	D (14.2%)
Forest interior	 Forest interior is the percentage of a watershed with forest cover that is at least 100 metres from the forest's edge. Some birds need this area to nest and breed. An A grade is forest interior covering more than 11.5%. 	0.3%	0.3%	F	D (3.3%)
Streamside cover	 Streamside cover is the percentage of the 30-metre area on both sides of open streams that is forested. An A grade is forest covering more than 57.5% of this streamside area. 	18.4%	18.4%	D	C (32.6%)



Overwinter Vegetative Cover on Agricultural Lands Agriculture comprises 84 per cent of the land use in this watershed.

- A minimum of 30 per cent of overwinter vegetative cover on agricultural lands might be expected if fields were in a corn-soybean-wheat rotation.
- Overwinter vegetative cover on agricultural lands, in this watershed, ranged from 6 to 22 per cent in recent aerial photography.*



Surface Water Quality



Indicator	Description	Result		2017 Grade	
		2012	2017	Little Ausable	Entire ABCA
Total phosphorus	 Total phosphorus is a nutrient. It enhances plant growth. It contributes to excess algae and low oxygen in streams. An A grade is a 75th-percentile* total phosphorus concentration of less than 0.020 mg/L. 	0.061 mg/L	0.047 mg/L	С	D (0.073)
E. coli (Escherichia coli)	 E. coli are bacteria found in human and animal waste. Their presence indicates water may contain other disease-causing organisms. An A grade is a geometric-mean* E. coli concentration of no more than 30 colony forming units (cfu) per 100 mL. 	72 cfu/ 100 mL	63 cfu/ 100 mL	В	C (104)
Benthic invertebrates	 Benthic invertebrates are small animals, without backbones, that live in stream sediments. Family Biotic Index (FBI) summarizes the numbers and types of these animals in a sediment sample. Values, from 1 (healthy) to 10 (degraded), reflect stream health. An A grade is an average FBI value of no more than 4.25. 	5.53	6.11	D	C (5.59)

^{*} The complete Ausable Bayfield Watershed Report Card at abca.ca has information on 2007 grades, definitions (such as 75th percentile and geometric mean), methods, and results.

Next Steps

How can you help?

You can:

 Maximize forest interior by connecting small woodlots to larger tracts and squaring up existing woodlots by planting trees along the forest edge.

Your community can:

 Manage stormwater by installing rain gardens and rain barrels and watching for the Yellow Fish Road™ program work done in Lucan.

Local agencies can:

 Continue to evaluate the cumulative effects of nutrient management planning at the watershed scale.

Take action!

We can help you to develop an individual action plan for your property. Interested in monitoring your watershed? Call us to find out how.



Thumbs up!

Doug Richards and Jane Sadler Richards, of Cordner Farms, have provided wildlife habitat by establishing a Tallgrass Prairie and improved water quality by fencing out cattle.

Grants

Funding may
be available
to help you
plant trees, control
erosion, and improve
water quality.
Call us to find out more.

Links to the Great Lakes

No matter where you live in the watershed, you are linked to the Great Lakes.

We rely on the lake as a source of drinking water, economic activity, and recreation.

Your personal action can make a difference for Lake Huron.

Visit lakehuroncommunityaction.ca



Ausable Bayfield Conservation Authority (ABCA), 71108 Morrison Line, RR 3 Exeter, ON • NOM 1S5 • Phone: 519-235-2610 • Toll-free: 1-888-286-2610 Facsimile: 519-235-1963 • E-mail: info@abca.ca • Website: abca.ca

Visit abca.ca for the complete Watershed Report Card for all Ausable Bayfield watersheds.